Available online at <u>www.ijpab.com</u>

DOI: http://dx.doi.org/10.18782/2582-2845.8661

ISSN: 2582 – 2845 *Ind. J. Pure App. Biosci.* (2021) 9(2), 272-283



Research Article

Peer-Reviewed, Refereed, Open Access Journal

Multidimensional Analysis for the Assessment of the Physicochemical Quality of Waters in the Chaillu Massif (Republic of Congo)

MBILOU Urbain Gampio¹, NGOUALA MABONZO Médard^{2*} and OBAMI-ONDON Harmel³

 ¹Water-environment Laboratory, Faculty of Science and Technology,
³Mechanics, Energetics and Engineering Laboratory, National Polytechnic School, Marien Ngouabi University, B.P. 69 Brazzaville, Republic of Congo
²Laboratory of Geography, Environment and Planning (LAGEA), Faculty of Letters,
Arts and Human Sciences, University Marien Ngouabi, B.P. 69 Brazzaville, Republic of Congo
*Corresponding Author E-mail: medngouala@yahoo.fr
Received: 6.03.2021 | Revised: 10.04.2021 | Accepted: 16.04.2021

ABSTRACT

The supply of drinking water to rural populations is ensured by spring water and rivers in the Chaillu massif in the southwest of the Republic of Congo. The objective of this study is to evaluate the different physicochemical parameters that govern the hydrochemistry of these waters. Principal Component Analysis (PCA) and Ascending Hierarchical Classification (CAH) were applied to the chemical data of 13 sampled water points. The average water temperature is 24, 20 ° C with an average pH of 6, 72. The average electrical conductivity is 41, 28 μ S / cm with extreme values between 26, 00 and 81, 00 μ S / cm. These waters are suitable for consumption outside certain water points whose lead concentrations are higher than WHO standards. Three principal components accumulate a total variance of 63,168% of the 17 variables. PCA and CAH highlight three hydrogeochemical processes in the hydrochemical evolution of groundwater. Acid hydrolysis of silicates produces Ca²⁺, Mg²⁺ and SO₄²⁻ ions in water. Redox appears to be the source of iron and manganese. The concentrations of NO₃⁻ and Cl⁻ are related to the decomposition of organic matter. The hydrochemistry of the water in this massif is governed by natural factors.

Keywords: Congo, Chaillu massif, Hydrochemistry, Surface water, Groundwater.

INTRODUCTION

Water is an essential element for the life and for the real and sustainable socio-economic development of a country. It is one of the driving forces behind the organization and development of territories. Unevenly distributed over the earth and sometimes present in limited quantities, it constitutes a major environmental issue.

Cite this article: Gampio, M.U., Médard, N. M., & Harmel, O. O. (2021). Multidimensional Analysis for the Assessment of the Physicochemical Quality of Waters in the Chaillu Massif (Republic of Congo), *Ind. J. Pure App. Biosci.* 9(2), 272-283. doi: http://dx.doi.org/10.18782/2582-2845.8661

This article is published under the terms of the <u>Creative Commons Attribution License 4.0</u>.

The importance of water and in particular groundwater is not to be demonstrated. Groundwater is an invaluable supply of drinking water for humanity in domestic, industrial and agricultural sectors in many countries. Groundwater has become the main source of freshwater supply for rural communities (Ghislain et al., 2012). Groundwater is also a freshwater resource for rural communities. However, the captured water may contain elements that can have adverse health effects, such as pathogenic microorganisms, unwanted substances or even toxic substances (Yapo et al., 2010; & Jang et al., 2012). These substances can come either from the physical environment in which the water has evolved, or from discharges of certain human activities for which water has become the receptacle. The Republic of Congo, which is one of the wettest countries in Africa, is experiencing major water supply problems. Nearly 60% of the Congolese population use more or less protected and uncontrolled water collection facilities. Only large urban agglomerations have access to drinking water supplied by the National Water Distribution Company in the acronym SNDE (Moukolo, 2001). In the Chaillu massif, the difficulties linked to the management of the water supplying the various localities of this massif, constitute a major problem which these localities must face. Indeed, the use of this

untreated water is dangerous and has serious consequences on their health. The objective of this work is to assess the physico-chemical quality and to determine the processes at the origin of the mineralization of the waters of this massif.

Geographic setting of the study

The Chaillu massif is a geomorphological region shared by Gabon and Congo. In Congo, it occupies the southwestern part of the republic, between latitudes 2°00 and 3°30 south and longitudes 11 ° 00 to 14 ° 50 East extends over and the administrative departments of Lékoumou and Niari (Figure 1). This massif covers an area of around 40000 km² (Novikoff, 1974). From a geological point of view, the Chaillu massif is entirely made up of Precambrian formations with several series, namely: the Inkisi series, the Mpioka series, schisto-limestone series, and the Louila series (Atlas, 2001). Its soils are classified in the category of yellow, reworked soils where the three ferralitic soils, hydromorphic and modal soils clearly appear (Dadet, 1969). The Chaillu massif is dominated by the forest which covers its whole. Its climate is of the humid tropical type characterized by an alternation of two seasons: a hot and rainy season which extends from November to April and a dry and cool season from June to September (Samba-Kimbata, 2002).

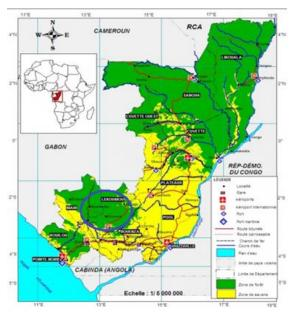


Figure 1: Location of the study area

MATERIALS AND METHODS

SAMPLING METHOD

In order to achieve the target, a total of 52 samples were collected, during the entire sampling period (November 2019 & May 2020), and this in two types of structures (sources and rivers). Water sampling has always been carried out after complete renewal of the water column in order to guarantee the representativeness of the samples. The water intended for the chemical analyzes was taken in 500 ml flasks. The physical parameters (temperature, pH and electrical conductivity) were measured in the field, the chemical analyzes of the major ions (Na⁺, Ca²⁺, Mg²⁺, K^+ , Cl^- , SO_4^{2-} and HCO_3^{-}), were carried out in the laboratory of the l'IRSEN. These analyzes were carried out using a spectrophotometer using conventional methods recommended by French AFNOR standards. The potability of water is defined by physical, chemical and even biological parameters, but above all according to its use (Lallahem, 2002). A comparison of the levels of physical and chemical elements in the water at different points with the standards of the World Health Organization (WHO, Geneva, 2004) was carried out. The hydrochemical analysis was then carried out to characterize the geochemical facies of the waters of this contact zone. This diagram is very frequently used and gives very good results (Yermani et al., 2003; Alayat & Lamouroux, 2007; Kouassi et al., 2010; Ahoussi et al., 2011; Ahoussi et al., 2012; & Ahoussi et al., 2013). The statistical analysis was carried out on 13 samples and 17 variables using the XLSTAT 2016 software. These different analyzes make it possible to characterize the physicochemical aspects of the waters of the Chaillu massif.

The different methods used in this study will make it possible to know on the one hand the mechanism of water mineralization of the studied sites and on the other hand the relationships that exist between the water resources of the study area. The quality of the analyzes was checked by ion balance for the reliability of the results.

HYDROCHEMICAL DATA PROCESSING STATISTIC STUDY

For any geochemical study, the separate study of each of the variables is an important phase in the analysis of chemical behavior, but it is often insufficient. It is therefore necessary to analyze the data taking into account their multidimensional nature. To study the sources of water salinization, a statistical method was used: Principal Component Analysis (PCA).

THE MAIN COMPONENT ANALYSIS

Principal component analysis is a descriptive method whose objective is to present in graphical form the maximum amount of information contained in a database. This base is made up, in rows, of "individuals (sources and rivers)" on which "quantitative variables (major elements and trace elements)" are measured, arranged in columns. It makes it possible to reduce the number of variables in order to project the point cloud in a twodimensional subspace generated by pairs of factor axes or factors (Cloutier et al., 2008; & Ahoussi et al., 2012).

RESULTS

Results of physico-chemical measurements of water

The results of the various physico-chemical analyzes carried out on the waters of the Chaillu massif are shown in **Table I**.

Ind. J. Pure App. Biosci. (2021) 9(2), 272-283

Paramètres	Rivières (eau de surface) et Sources (eau souterraine)												
	R1	R2	R3	R4	R5	R6	R7	R8	S1	S2	S3	S4	S5
pН	6,2	6,5	6,7	6,6	6,5	6,7	6,7	6,8	6,8	6,28	7,13	6,6	6,83
T°C	25	24	24	24	24	24	25	25	24	24	24	24	25
CE	40	73	40	27,7	55	26	43	37,2	26	81	43	27,7	29
Ca ²⁺	18	10	16	15	10	14	16	15	13	11	14	18	17
Mg ²⁺	12	14	16	9	11	16	13	12	10	14	15	12	14
\mathbf{K}^+	6,2	4,1	5,5	7,2	5,2	9,5	11,7	8,2	6,6	5,9	4	6,1	12
Al ³⁺	0	0	0	0,03	0,05	0,07	0,09	0,05	0,06	0,07	0,05	0,01	0,04
NH_4^+	0,01	0,11	0,16	0,12	0,10	0,10	0,09	0,13	0,10	0,15	0,14	0,10	0,12
Cu ²⁺	0,13	0,16	0,20	0,12	0,14	0,15	0,13	0,11	0,12	0,13	0,15	0,13	0,10
Fe ³⁺	0,03	0,05	0,07	0,04	0,07	0,08	0,07	0,08	0,05	0,06	0,08	0,06	0,09
Pb ²⁺	0,18	0,21	0,16	0,10	0,14	0,20	0,22	0,20	0,19	0,18	0,15	0,12	0,11
Cr ³⁺	0,25	0,18	0,14	0,26	0,22	0,20	0,17	0,28	0,19	0,30	0,20	0,31	0,13
Mn ²⁺	0,018	0,016	0,02	0,02	0,01	0,01	0,01	0,02	0,01	0,013	0,02	0,02	0,015
CI.	2,3	1,22	0,75	1,01	1,40	1,22	4,7	9,5	7,1	7,7	1,32	0,99	2,33
S042-	9,00	8,00	6,00	12	9,00	13	8,00	13,00	10	16,00	10,00	14,00	10,00
P04	0,81	1,02	0,18	0,14	0,15	0,17	0,15	0,14	0,12	0,11	0,16	0,2	0,13
N03	0,12	0,15	0,11	0,6	0,7	0,15	0,17	0,15	0,8	0,7	0,1	0,8	0,4

Table I. Physico-chemical results of the laboratory

Analysis of this table shows that the waters of the Chaillu massif are acidic, with a pH varying from 6,2 to 7,13, for an average of 6,64. The electrical conductivity of water varies from 26,00 to $81,00 \ \mu\text{S}$ / cm, with an average of $42,17 \ \mu\text{S}$ / cm. These waters are generally weakly mineralized.

Hydrochemical classification of water

La classification hydrochimique des eaux dans le diagramme de Piper montre une prédominance des ions chlorures sur les ions sulfatés. Le calcium (Ca^{2+}) constitue le cation le plus important, puis vient ensuite le potassium (K^+) (**Figure 2**).

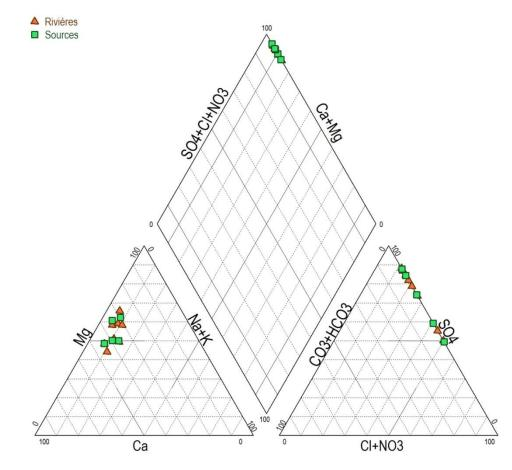


Figure 2: Classification of the waters of the rivers of the Chaillu massif from the Piper diagram

R1 : Mouala, R2 : Mata, R3 : Foula, R4 : Lisso, R5 : Lekoumou, R6 : Singé, R7 : Loyo, R8 : Lelali, S1 : Tembelé, S2 : Aloumou, S3 : Bakoumi, S4 : Obagala, S5 : Lekesei

Ind. J. Pure App. Biosci. (2021) 9(2), 272-283

The Stabler diagram (**Figure 3**) makes it possible to represent the chemical facies of several waters. Each sample is represented by a broken line. The concentration of each chemical element is shown by a vertical line on a logarithmic scale. The broken line is formed by connecting all the dots representing the different chemical elements. When the lines intersect, a change in chemical facies is evident.

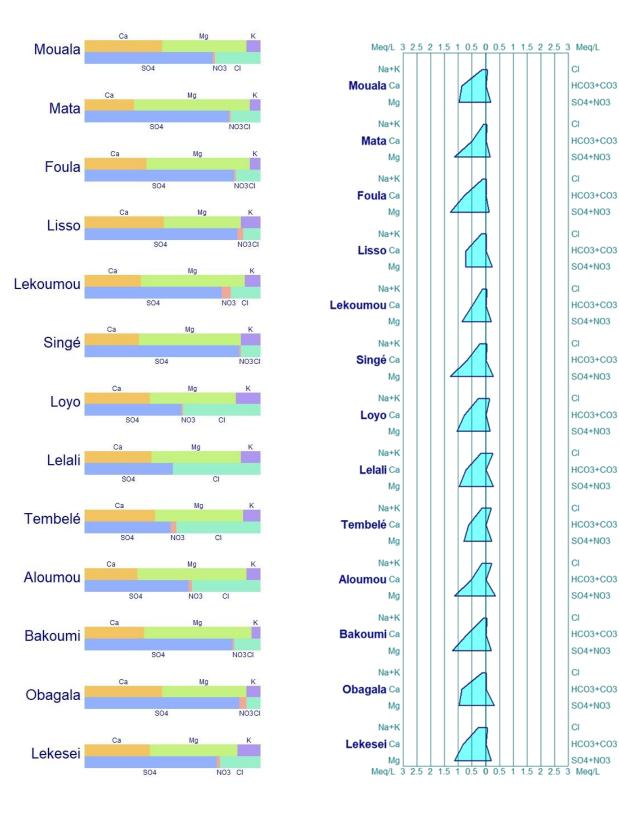


Figure 3: Classification of ions from the stabler Diagram Copyright © March-April, 2021; IJPAB Figure 4: Stiff Diagram

Ind. J. Pure App. Biosci. (2021) 9(2), 272-283

Gampio et al.Ind. J. Pure App. BThe predominance of the chlorinated and
sulphated calcium and magnesian facies is
shown through the Stiff diagram (Figure 4).Through these representations, the surface
waters of the Chaillu massif present a
chlorinated and sulphated calcium and

magnesian facies. According to the Schöeller-Berkaloff diagram (**Figure 5**), the dominant ions are chlorides for anions and calcium for cations. The concentrations are ordered as follows:

Cl-> SO4-- and Ca ++> Mg ++> Na + K

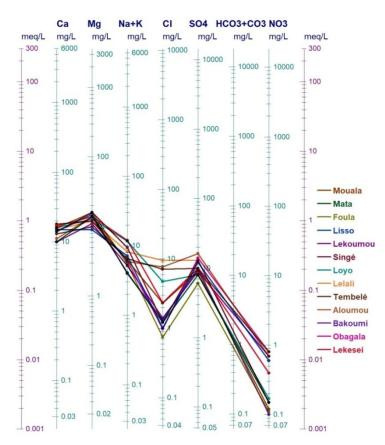


Figure 5: Schöeller Berkaloff diagram

The Wilcox diagram (Figure 6) shows that the surface water of the Chaillu massif is excellent.

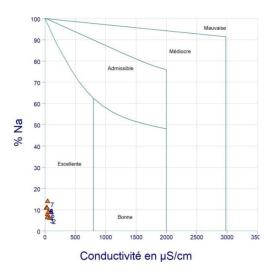


Figure 6: Wilcox Diagram

Ind. J. Pure App. Biosci. (2021) 9(2), 272-283

Gampio et al.

Results of the multivariate statistical *Study Principal Component Analysis (PCA)*

The eigenvalues of the factors are presented in **Table II**. The first two factors represent 63.17% of the expressed variance (**Table II**).

These factors combine the maximum of the expressed variance and are sufficient to accurately reflect the information sought. The correlation matrix between the different variables is presented in **Table III**.

Table II. Specific values of the ACP									
	F1	F2	F3	F4					
Valeur propre	6,60	4,14	3,9007	2,36					
Variabilité (%)	38,81	24,36	22,944	13,89					
% cumulé	38,81	63,17	86,11	100,00					

The correlation matrix which presents the different correlations between the variables

necessary for understanding the phenomena studied is presented in **Table III**.

	pН	CE	Т	Ca ²⁺	Mg ²⁺	\mathbf{K}^{+}	Al ³⁺	$\mathbf{NH_4}^+$	Cu ²⁺	Cr ³⁺	Fe ³⁺	Pb ²⁺	Mn ²⁺	Cl	SO4 ²⁻	PO ₄ ⁻	NO ₃ ⁻
pН	1																
CE	-0,606	1															
Т	0,182	-0,296	1														
Ca ²⁺	0,295	-0,733	0,466	1													
Mg^{2+}	0,147	0,488	0,280	-0,043	1												
\mathbf{K}^{+}	-0,031	-0,328	0,945	0,443	0,000	1											
Al ³⁺	-0,143	0,617	-0,146	-0,935	0,109	-0,150	1										
$\mathbf{NH_4}^+$	-0,149	0,854	-0,049	-0,594	0,822	-0,241	0,591	1									
$\mathbf{C}\mathbf{u}^{2+}$	0,187	0,329	-0,800	-0,325	0,275	-0,950	0,072	0,386	1								
\mathbf{Cr}^{3+}	-0,690	0,483	-0,697	-0,156	-0,081	-0,588	-0,181	0,105	0,486	1							
Fe ³⁺	0,503	-0,119	0,748	0,401	0,761	0,492	-0,159	0,347	-0,201	-0,601	1						
\mathbf{Pb}^{2+}	-0,243	0,453	-0,632	-0,908	-0,354	-0,522	0,799	0,217	0,311	0,193	-0,689	1					
Mn ²⁺	0,512	-0,076	-0,073	0,399	0,650	-0,347	-0,466	0,271	0,602	0,072	0,547	-0,536	1				
Cľ	-0,563	0,521	-0,268	-0,825	-0,370	-0,076	0,801	0,191	-0,156	0,139	-0,609	0,853	-0,839	1			
SO4 ²⁻	-0,901	0,696	-0,395	-0,245	0,088	-0,276	0,000	0,310	0,195	0,895	-0,430	0,150	-0,115	0,307	1		
PO ₄ ⁻	0,248	-0,461	-0,215	0,733	0,000	-0,277	-0,899	-0,403	0,370	0,354	0,058	-0,601	0,695	-0,819	0,048	1	
NO ₃ .	-0,724	-0,009	-0,293	-0,051	-0,779	0,031	-0,100	-0,525	-0,307	0,524	-0,818	0,301	-0,707	0,514	0,522	-0,049	1

This matrix shows an important correlation between T-K⁺ (0,945); $Cr^{3+} - SO_4^{2-}$ (0,895); CE - NH₄⁺ (0,854); Pb²⁺ - Cl⁻ (0,853); Mg²⁺ -NH₄⁺ (0,822) and Al³⁺- Cl⁻ (0,801). There is also to a lesser degree a correlation between variables such as Al³⁺ - Pb²⁺ (0,799); Mg²⁺ - Fe³⁺ (0,761); T- Fe³⁺ (0,748); Ca²⁺ -PO₄⁻ (0,733); CE-SO₄²⁻ (0,696); Mn²⁺ -PO₄⁻ (0,695); Mg²⁺-Mn²⁺ (0,650); CE-Al³⁺ (0,617); Cu²⁺ -Mn²⁺ (0,602); Al³⁺ -NH₄⁺ (0,591); Fe³⁺ -Mn²⁺ (0,547); Cr³⁺ -NO₃⁻ (0,524); SO₄²⁻ - NO₃⁻ (0,522); CE-Cl⁻ (0,521); Cl⁻ NO₃⁻ (0,514); pH-Fe³⁺ (0,503); pH-Mn²⁺ (0,512). These different

Copyright © March-April, 2021; IJPAB

correlations reflect the influence of each parameter in the mineralization of the waters of the Chaillu massif. The Principal Component Analysis (Figure 7) carried out on the water family of the Chaillu massif shows, always taking into account the same parameters (17) as the two axes make it possible to explain 63,168% of all the variances which is quite significant. The F1 axis represents 38,812% of the variance. This percentage is an indicator of geochemical acquisition heterogeneity in the of mineralization. It is related to the

mineralization of water between the ground and to surface pressures. The F1 axis groups together electrical conductivity, copper. ammonium, chromium, sulphates, aluminum, lead, chlorides and nitrate. In this group, the association of chloride, lead, aluminum, ammonium, nitrates and sulphate ions corresponds to the environmental pole of water mineralization. The remainder, conductivity, copper and chromium are indicators of the environment influenced by recent waters subjected to a mechanism of rapid acquisition of mineralization or anthropogenic pollution. On F1 the electrical conductivity, chromium, sulfate, ammonium, lead and aluminum are well correlated. The F2 axis pits manganese, magnesium, iron and phosphate against calcium, temperature and potassium. It is linked to the mineralization of water between the ground and the various geological formations. We also notice on this axis F2 the grouping of temperature, calcium and potassium. These associations (temperature and potassium-iron; magnesium-iron; calciumphosphate; manganese-phosphate; pH and iron-manganese; magnesium-manganese) are

characteristics of the alteration minerality in a semi-captive environment in a context of Precambrian. As a first approximation, the F2 axis has two roles: it first indicates the residence time of water (calcium, magnesium); then it opposes the recent waters nitrates and nitrites to sulfates and pH and to a lesser extent to chlorides. It explains the nitrification process occurring in effluents. The assessment of the quality of the groundwater studied was also made by grouping the water points sampled (sources and rivers) into heterogeneous zones. This classification makes it possible to reduce the number of sampling sites in the case of a temporal monitoring program. Figure 8 shows the results of the classification of sampling points into heterogeneous areas. Three classes stand out in this classification: C1, C2 and C3. In these associations between sources and rivers are evident. This is the case for S1, S2, R6, R7 and R8 in class C1; from source and rivers S3, R2 and R3 in class C2; S4, S5 and R1, R4 and R5 in class C3. The associations in classes C1 and C3 are at approximately the same significant level.

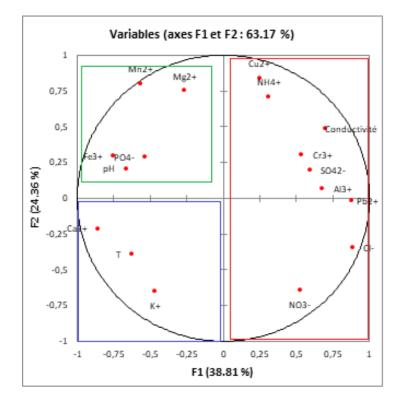


Figure 7: Analysis in the F1-F2 factorial plane

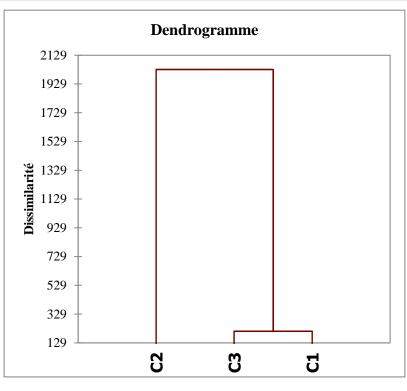


Figure 8: Classification of sources and rivers

Water quality compared to WHO standards The comparison of the physico-chemical characteristics of the waters of the Chaillu massif region with the WHO guideline values (WHO, 2008) are presented in the table below Table IV). This comparison shows that with the exception of lead, the waters of this area have mineral element contents well below the WHO guideline values. These waters are of good quality and can be used for human consumption. The results of the physicochemical parameters of the sampled water are reported in Table IV. The average values of pH, temperature and electrical conductivity are respectively 6.28 \pm 6.20; 25 \pm 24 ° C and 73 \pm 26 μ S.cm⁻¹ for river water and 7,13 ± 6,6 ; 25 \pm 24 ° C and 81 \pm 26 μ S.cm⁻¹ for spring water. The average values of the contents of magnesium, potassium and sulphate do not show any significant difference in the waters of rivers and that of springs. Ammonium and calcium, on the other hand, show a significant difference between the waters of rivers and springs with respective average contents of

 $0,16 \pm 0,01$ and $0,15 \pm 0,10$ mg.L⁻¹ for ammonium and 18,00 ± 10,00 and 18,00 ± 11,00 mg.L⁻¹ for calcium. Spring water is therefore more loaded with ammonium, un like that of the richest in calcium. Spatially, the high values for electrical conductivity are observed in the source (S2) (Figure 7) and in rivers (R2 and R5) with maximum levels greater than 50 μ S.cm⁻¹ (Figure 8). The maximum levels of chlorides (Cl⁻), although below the WHO guideline, show high concentrations in the R8 Lelali river (9, 50 $mg.L^{-1}$), as well as in the S1 sources of Tembelé $(7,1 \text{ mg.L}^{-1})$ and S2 from Aloumou $mg.L^{-1}$) (Figure (7.70)7 and 8). Orthophosphates (PO_4^{3-}) record low concentrations in both rivers and springs. The nitrate (NO₃) concentrations recorded in rivers and springs are very low compared to the value recommended by the WHO directive, which is 50 mg.L⁻¹ (**Table IV**). The trace metallic elements Iron (Fe²⁺), Manganese (Mn^{2+}) (Al^{3+}) and Aluminum have heterogeneous concentrations.

Ind. J. Pure App. Biosci. (2021) 9(2), 272-283

Table IV. Summary of the measurements of the physico-chemical parameters of the waters of the Chaillu massif region

	massii regi	UII III			
	Valeur Guide				
Paramètres Physico-chimiques	OMS	Mini	Maxi	Moyenne	Ecart-type
pH	6,5 - 9,00	6,28	7,13	6,72	0,31
CE (µS/cm)	300.0	26,00	81,00	41,28	23,23
T°C	12 - 30	24,00	25,00	24,20	0,45
$\operatorname{Ca}^{2+}(\mathrm{mg/L})$	75.0	11,00	18,00	14,60	2,88
Mg^{2+} (mg/L)	50	10,00	15,00	13,00	2,00
K^{+} (mg/L)	12	4,00	12,00	6,92	3,01
$Al3^+$ (mg/L)	0,1	0,01	0,07	0,04	0,02
NH4 ⁺ (mg/L)	0,5	0,10	0,15	0,12	0,02
Cu^{2+} (mg/L)	1,00	0,10	0,15	0,12	0,02
$\operatorname{Cr}^{3+}(\operatorname{mg/L})$	-	0,13	0,31	0,22	0,08
$\operatorname{Fe}^{3+}(\operatorname{mg/L})$	0,2	0,05	0,09	0,06	0,02
Pb^{2+} (mg/L)	0,01	0,11	0,19	0,15	0,04
Mn^{2+} (mg/L)	0,5	0,01	0,02	0,01	0,01
Cl ⁻ (mg/L)	200	0,99	7,70	3,88	3,25
SO_4^{2-} (mg/L)	250	10,000	16,000	12,000	2,828
$PO_4^{-}(mg/L)$	5	0,110	0,200	0,144	0,036
NO ₃ (mg/L)	50	0,100	0,800	0,560	0,305

Pollution parameters

The mineral elements that we have classified among the pollution parameters were

monitored for each water (surface and groundwater) sampled. Their concentrations are shown in **Figure 9.**

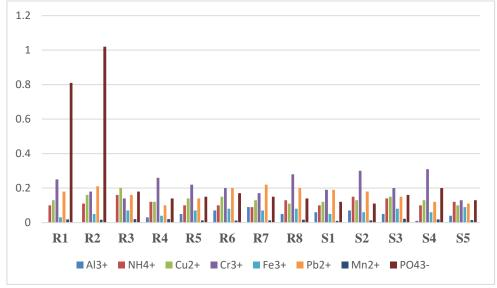


Figure 9: Some parameters of surface and groundwater pollution in the study area

CONCLUSION

The objective of this study was to evaluate the various physicochemical parameters which control the hydrochemistry of the waters of the Chaillu massif using multivariate statistical analysis techniques (PCA and CAH). In terms of the physical parameters measured in the laboratory, the average water temperature of **Copyright © March-April, 2021; IJPAB**

springs and rivers is 24, 20°C. The waters throughout this region are acidic with an average pH of 6,72. The average electrical conductivity is 41, 28 μ S / cm with extreme values between 26, 00 and 81, 00 μ S / cm. Overall, the waters are weakly mineralized and suitable for drinking. However, some water points have critical lead values and have

concentrations above the WHO standard. Water from these points must be treated before consumption because of the health risks it presents. Principal Component Analysis showed that the first three factors add up to 63,168% of the total variance expressed by the 17 variables. Furthermore, the combined analysis of PCA and CAH suggests that the hydro geo chemical characteristics of spring and river waters are mainly controlled by processes, the main one being the acid hydrolysis of silicate minerals. Specifically, in the region of the Chaillu massif, minerals such as biotite and micas produce most of the chemical elements in water such as Ca^{2+} , Mg²⁺, SO₄²⁻. Concentrations of nitrates and chlorides in water are attributed to the impact of the biogeochemical cycle (destruction of vegetation, decomposition of organic matter). In addition, the high concentrations of lead in water is linked to the oxidation-reduction phenomenon. This study has shed light on the processes that govern the hydrochemistry of the waters of this region. These results could help the authorities in charge of water supply to the populations for better planning and rational use of water resources in this forest region.

REFERENCES

- Ahoussi, K. E., Soro, N., Kouassi, A. M., Soro, G., Koffi, Y., & Bet Zade, S. P. (2010). Application of multivariate statistical analysis methods to the study of the origin of heavy metals (Cu2 +, Mn2 +, Zn2 + and Pb2 +) in the water of the groundwater tables of the city of Abidjan. International Journal of Biological and Chemical Sciences, 4 (5), pp. 1753-1765.
- Ahoussi, K. E., Oga, Y. M. S., Koffi, Y. B., Kouassi, A. M., Soro, N., & Biemi, J. (2011). Hydro geo chemical and microbiological characterization of water resources at the site of a Technical Landfill Center (TEC) on the Coast d'Ivoire: Case of the Kossihouen CET in the District of Abidjan (Ivory Coast). International

Journal of Biological and Chemical Sciences, 5, pp. 2114-2132.

- Ahoussi, K. E., Koffi, Y. B., Kouassi, A. M., Soro, G., Soro, N., & Biémi, J. (2012). Physico-Chemical and Bacteriological Characterization of Water Resources of Localities Located Near the Ebrié Lagoon In the Commune of Marcory (District of Abidjan, Ivory Coast): Case of the Village of Abia Koumassi. European Journal of Scientific Research, 89(3), pp. 359-383.
- Ahoussi, K. E., Koffi, Y. B., Kouassi, A. M., Soro, G., & Biemi, J. (2013). Hydrochemical and microbiological study of spring water from the mountainous west of Côte d'Ivoire: Case of the village of Mangouin-Yrongouin (Biankouman subprefecture). Journal of Applied Biosciences, 63, pp. 4703-4719.
- Alayat, H., & Lamouroux, C. (2007). Physicochemical characterization of thermomineral waters from the Cheffia mountains (extreme northeastern Algeria). The Thermal and Climatic Press, 144, pp. 191-199.
- Atlas, (2001). Republic of the Congo. Ed. JA, Paris: pp. 12, 14-16, 18, 22-25 (2001).
- Cloutier, V., Lefebvre, R., Therrien, R., & Savard, M. M. (2008). Multivariate statistical analysis of geochemical data indicative of as the hydrogeochemeical evolution of groundwater in a sedimentary rock aquifer system. Journal of Hydrology, 353, pp. 294-313.
- Dadet, P. (1969). Explanatory note of the geological map of the Republic of Congo, Brazzaville at 1 / 500,000, BRGM brief n ° 70, Congo -Brazzaville, ORSTOM, pp: 12 - 24.
- Ghislain, T. Y., Feumba, R., Wethe, J., Ekodeck, G. E., & De Marsily, G. (2012). Assessment of the suitability of groundwater for domestic and irrigation purposes: a case study of the Mingoa river basin, Yaoundé, Cameroon. Journal ofWater

Copyright © March-April, 2021; IJPAB

ISSN: 2582 - 2845

Resources and Protection, 4, pp. 285-293.

Jang, C. S., Chen, J. S., Lin, Y. B., & Liu, C.W. (2012). Characterizing hydrochemical properties of springs in Taiwan based on their geological origins. *Environ Monit Assess*, 184, pp. 63-75.

Gampio et al.

- Kouassi, A. M., Yao, K. A., Ahoussi, K. E., Seki, L. C., Yao, N. A., & Biémi J. (2010). Hydro chemical characterization of fissured aquifers in the N'zi-Comoé region (Center-East of Côte d'Ivoire). *International Journal of Biological and Chemical Sciences*, 4(5), pp. 1816-1838.
- Lallahem, N. (2002). Structure and hydrodynamic modeling of groundwater: Application to the chalky aquifer of the northern edge of the Paris basin. Doctoral thesis. *Univ. Sci. and Tech. from Lille.* 243 p.
- Matini, L., Moutou, J. M., & Kongo-Mantono, M. S. (2009). Hydrochemical evaluation of underground water in urban areas in the South-West of Brazzaville, Congo. *Africa Science* 05(1), pp. 82-98.
- Mbilou, U. G., Tchoumou, M., Ngouala Mabonzo, M., & Balounguidi J. (2016). Hydro geo chemical and micro biological characterization of ground water in the multilayer aquifer system of the Pointe-Noire region in the Republic of Congo. *Larhyss Journal, n* ° 28, pp. 257-273.
- Moukandi N'kaya, G. D. (2012). Hydrogeological and hydrochemical study in situ and hydrodynamic modeling of the aquifer system of the sedimentary basin of the Pointe -Noire region. Doctoral thesis. Marien Ngouabi University, Congo-Brazzaville, 132 p.

- Moukolo, N., & Cheikh Bécaye, G. (2001). Problem of groundwater contamination by domestic waste in the metropolises of Black Africa: Case of the Brazzaville water table in Congo, *Sécheresse*, *3*(12), pp: 175-82.
- Ngouala Mabonzo, M. (2016). Mapping of the underground hydrography of the Loémé watershed using Geographic Information Systems (S.I.G). Doctoral thesis, Marien Ngouabi University, 197 p.
- Novikoff, A. (1974). The alteration of rocks in the Chaillu massif (People's Republic of the Congo). Formation and evolution of clays in a ferrallitic zone. Doctoral thesis, Louis Pasteur University of Strasbourg, 316 p.
- Obami Ondon, H. (2020). Study of the hydrodynamic and physico-chemical functioning of the deep aquifer of the Mbé plateau in Pool-Nord. Doctoral thesis, Marien Ngouabi University, Ecole Nationale Supérieure Polytechnique. 150 p.
- WHO, (2008). Guidelines for Drinking-water Quality. Third edition, incorporating the first and second Addenda, Recommendations, *Geneva*, 1, 515 p.
- WHO, (2004). Quality guidelines for drinking water. Geneva.
- Tapsoba, S. A. (1995). Contribution to the Geological and Hydrogeological study of the region of Dabou (South of Côte d'Ivoire): Hydrochemistry, Isotopy and Groundwater Aging Index, 3rd cycle thesis of the National University of Côte d 'Ivory, 200 p.
- Samba-Kimbata, M. J. (2002). Bioclimatic rhythm and phenological behavior of vegetation in the Republic of Congo. Ann. Univ. Marien Ngouabi: pp 81 – 92.